
IPRO 307

Intermodal Solutions

Vaiibhav Patel William Cabrera Richard Rokita

Intermodal Yards

- Intermodal freight is the fastest growing segment of US freight industry
- Most utilized way to transport shipments
- Chicago is the third largest intermodal freight hub in the world
- Has 19 intermodal yards with 700 miles of loading and unloading tracks



The Issue

- Intermodal yards often waste space
- Cause influx of traffic into surrounding area
- Intermodal freight is expected to double in 10 years
- Need to optimize performance with low cost and positive environmental benefits.
- Efficiency is how easily accessible intermodal yards are



Harvey Intermodal Yard

Current Entrance

- Intermodal yard at Harvey, IL
- Off of Interstate 8o/294
- Mi-Jack Products based in Hazel Crest, IL
- Create products that increase efficiency of intermodal yards
- Would benefit from proposals on improving accessibility to intermodal yard





Team Organization




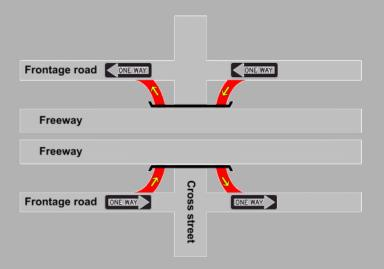
- Yard Design
 - Design method of increasing accessibility to intermodal yard
 - Create 3D walkthrough of project

- Community Impact
 - Research large-scale impact project will have on surrounding region
 - Understand zoning laws and environmental impact on community

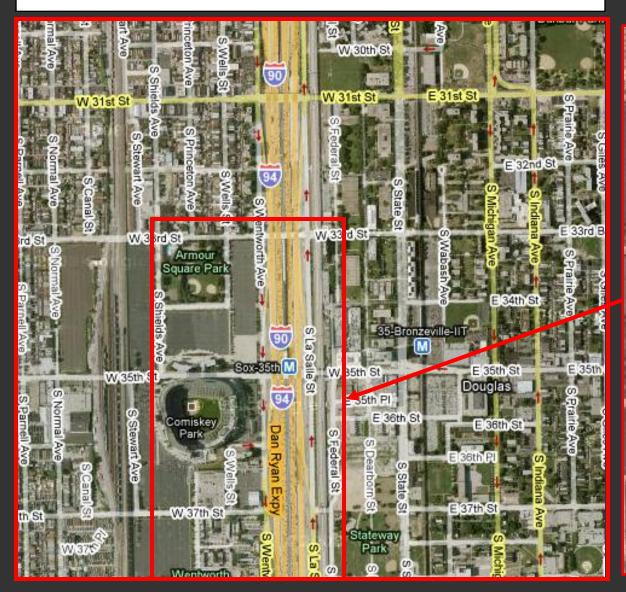
Frontage Roads

- What is a frontage road?
- Types
- Turnarounds
- Benefits
- Cons





The photo below shows the frontage road system that runs alongside the Dan Ryan highway in Chicago, IL.






Des

Desi

• Fi

• Si

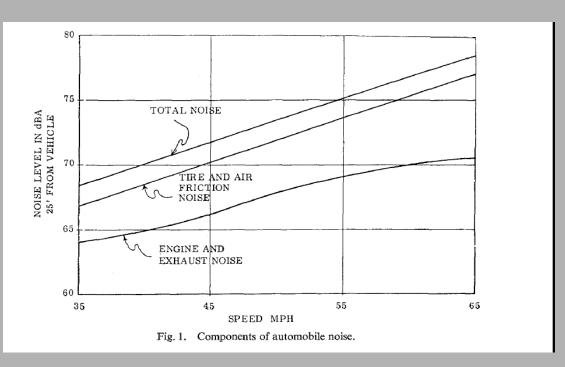




Noise

- Noise Pollution -Ethics
- Noise relates to traffic speed and vehicle type.
- Residential areas 525
 ft from the highway.
- Industry 150 ft from the highway.

Noise (single car) vs. Speed (MPH)



Zoning



- Zoning is the designating of land use.
- Industrial, residential, commercial, and agricultural areas are separated into zones to ensure that new development doesn't interfere with the existing use of an area.

Overcoming Obstacles


- Software Learning Curves
 - AutoCAD intensive project
 - Google Earth and SketchUp
 - GIS



- Making Sure to be working in parallel rather than sequentially
 - Working on highway design and yard layout

Future Steps

- 3D Scale Model of Highway
 - New frontage roads
 - Highway layout into the yard



- Design in Google Earth and/or Arc GIS
 - Detailed Mapping of Intermodal Yard
 - New yard design to accommodate highway offramps
 - Improved truck flow within yards

Thank You! Questions?